CONNECT NEW MEXICO PILOT PROGRAM

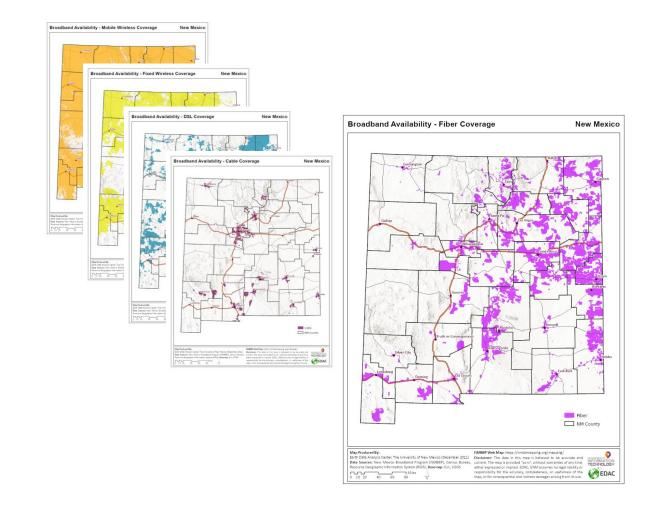
INTERACTIVE BROADBAND MAP



EARTH DATA ANALYSIS CENTER (EDAC), UNIV OF NEW MEXICO

EDAC has supported the NMBBP Mapping requirements since 2010.

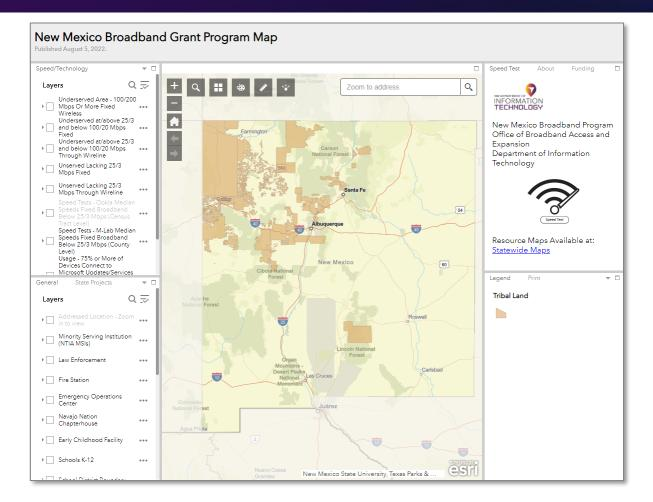
Mapping objective: support data acquisitions, processing, analytics, and public access of broadband data for the state.



INTERACTIVE BROADBAND MAP


The Interactive Broadband Map delineates unserved and undeserved areas.

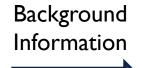
The map provides contextual community information such as demographics, community institutions, and broadband data.

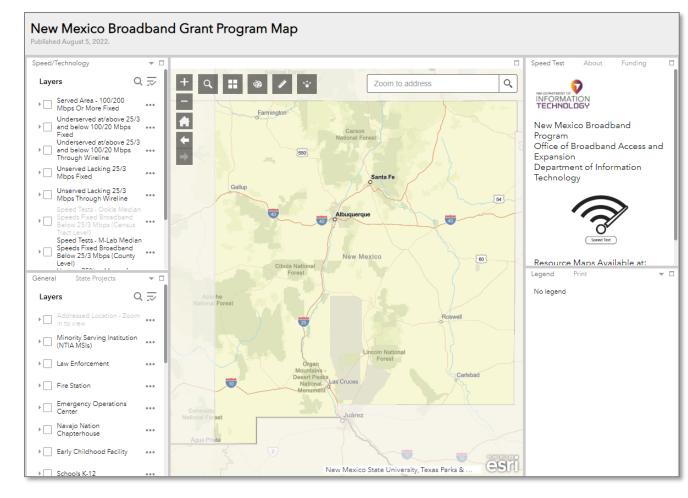


https://arcg.is/InOmIm0

INTERACTIVE BROADBAND MAP





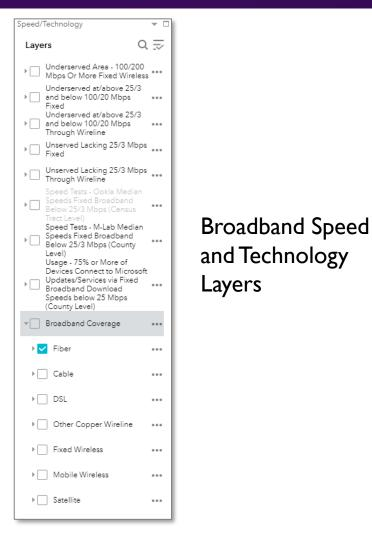


Speed Test, User Guide, & Links



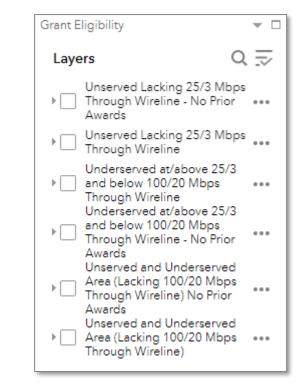
Legend, Query, Print Functions & Data Download Links

BROADBAND DATA LAYERS SECTION

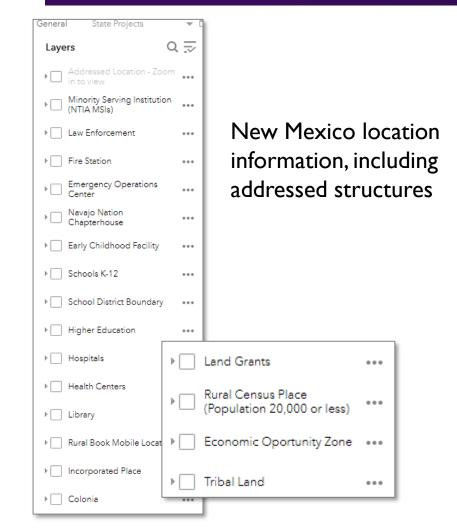


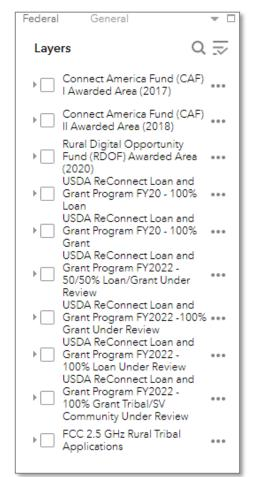
Statistics - -Q 🚽 Layers Educational Attainment Boundaries - by County (ACS- *** Census) Educational Attainment - by Tract (ACS-Census) - Zoom in ••• ▶ Income - Median Household by County (ACS-Census) Income - Median Household by Tract (ACS-Census) - Zoom ••• in to view Internet Access by Age -County (ACS-Census) ... Internet Access by Age - Tract (ACS-Census) - Zoom in to Internet Access by Education County (ACS-Census) Internet Access by Education Data about Tract (ACS-Census) - Zoom ••• Race Predominance - by Internet Access ... County (ACS-Census) Race Predominance - by Tract and Demographics (ACS-Census) - Zoom in to ••• Percent of Households with No Internet Subscriptions or ••• No Access (ACS - Census)

Areas of Grant Eligibility



BACKGROUND INFORMATION SECTION





New Mexico Federally Funded Broadband Projects

General State Projects **v** Q 🔁 Layers New Mexico Public F Regulation Commission ... Awarded Area (2018-2020)

New Mexico funded Broadband Projects

LEGEND, PRINT, QUERY AND DATA DOWNLOAD LINK SECTION



User can:

- View symbology of selected datasets
- Print map of selected datasets
- Select area of interest and download a csv file of addressed structures

GIS DATA DOWNLOAD

